Field models from CHAMP data: The main field model POMME-3 and the lithospheric field model MF4

- Main field
- Crustal field
- Magnetosphere + induced
- F-region ionospheric fields
- Ocean tidal fields
- Outlook and summary

Stefan Maus (CIRES, NGDC), Martin Rother and Hermann Lühr (GFZ, Potsdam)





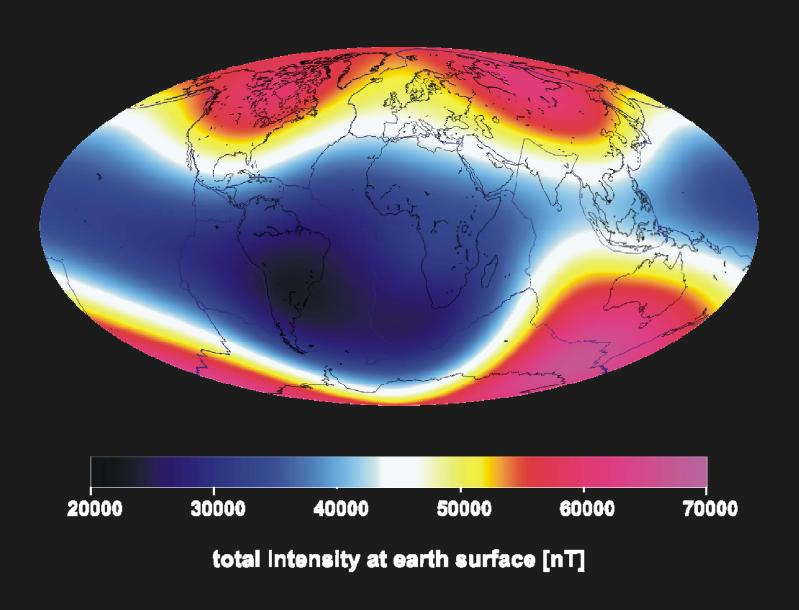




Use of magnetic field models

- Parent models for IGRF and WMM (navigation)
 - → Need accurate prediction of field for upcoming 5 year epoch
- Magnetic field Interpretation (Core flow, Crustal magnetization)
 - → Need accurate field at Earth surface or C/M boundary
- Subtract model from observation to obtain residuals (e.g. to study induction, ionospheric currents)
 - → Need accurate field estimate at observatory or satellite location

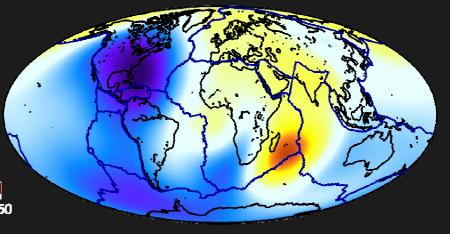
Main field originating in the Earth's core



Change of the main field in 2005

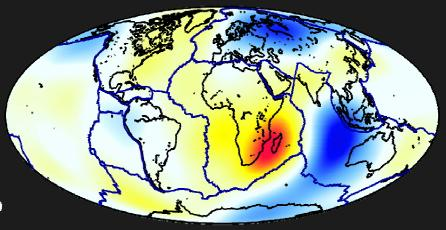




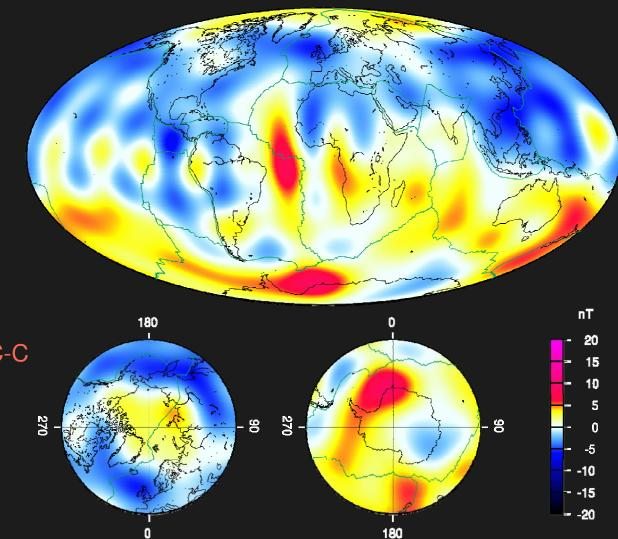


Secular acceleration





Difference between independent CHAMP and Oersted/SAC-C field models in 2002

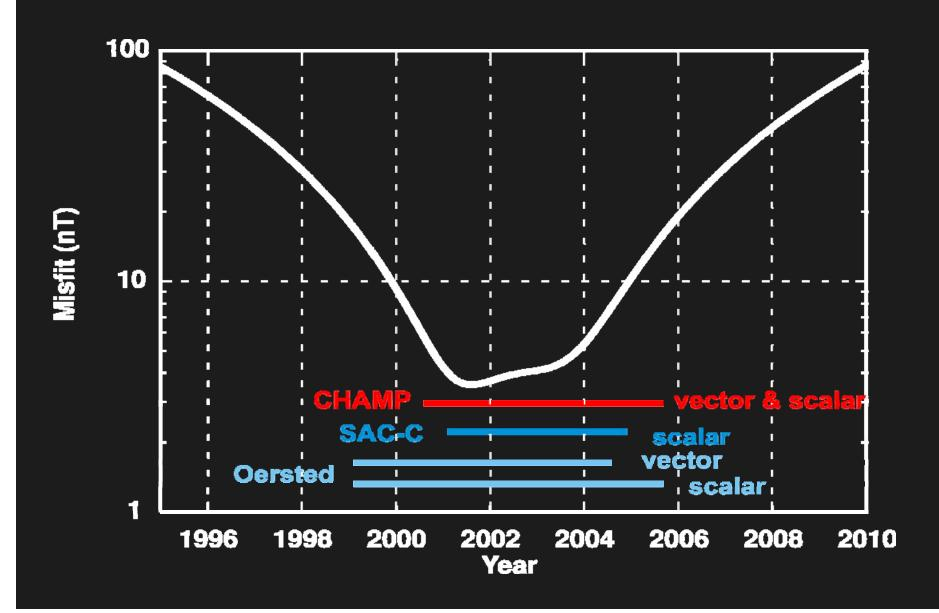


Difference in vertical component at Earth's surface

CHAMP — Oersted/SAC-C

RMS < 4 nT

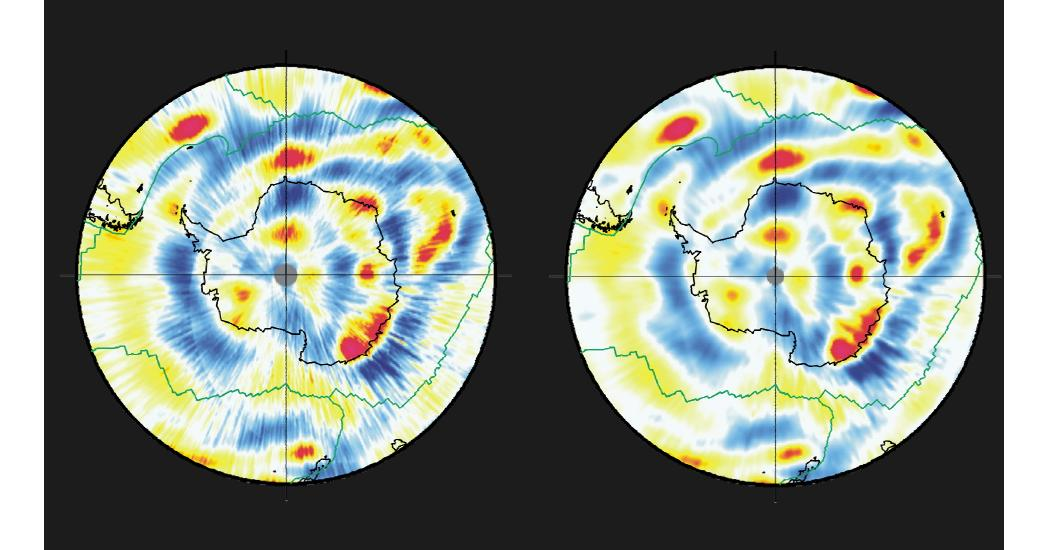
Difference between independent CHAMP and Oersted/SAC models



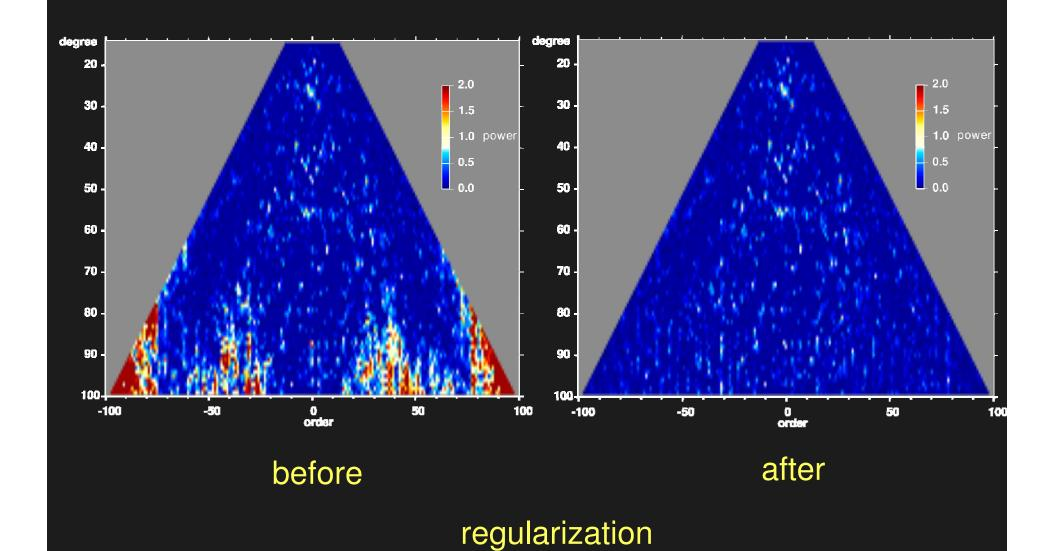
MF4 Crustal field model processing steps

- Select data using indices Kp, Dst, IMF
- Reject tacks with ionospheric bubbles (Stolle)
- Subtract POMME-2.4
- Subtract predicted ocean tidal fields (Kuvshinov)
- Subtract approximations for diamagnetic effect
- Subtract model for gravity driven currents
- Along track filter: sph. harm. degree 1
- Identify and discard remaining tracks with high rms
- Line leveling
- Least squares estimation of coefficients (with regularization)

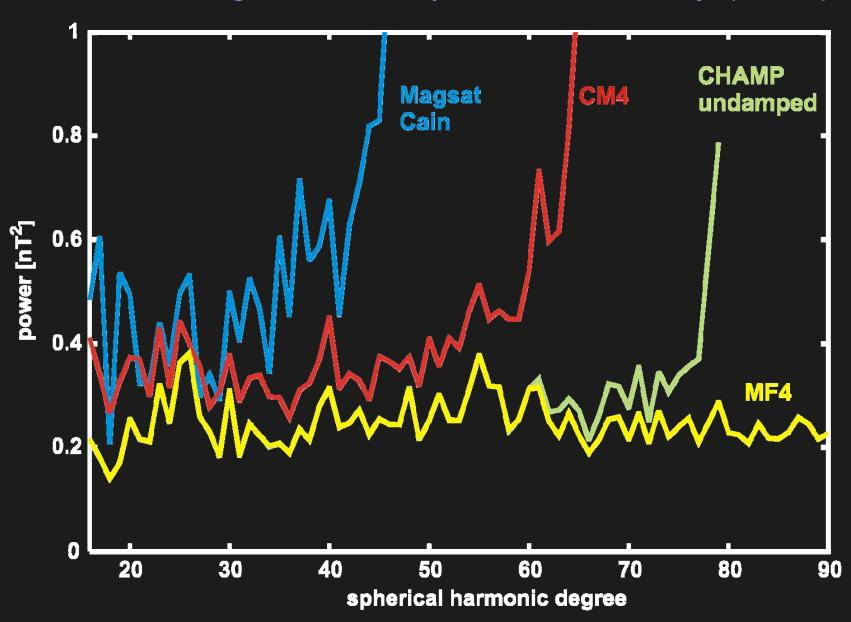
Before and after line leveling



MF4 coefficient matrix



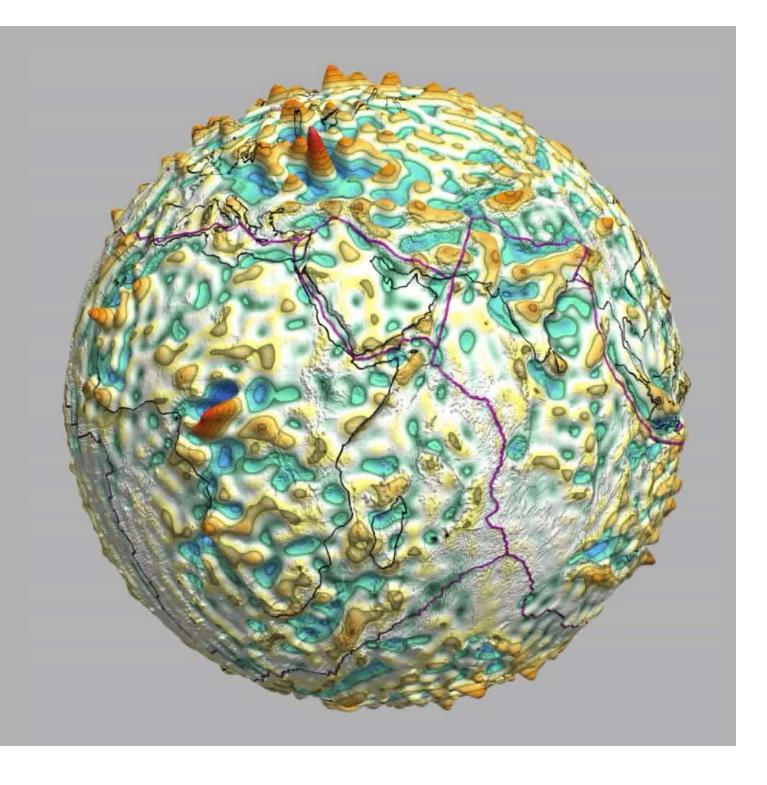
Mauersberger/Lowes spectra divided by (2n+1)



Visible crustal magetic field (MF4 model to SH deg 90)

Downward continued to 100 km altitude

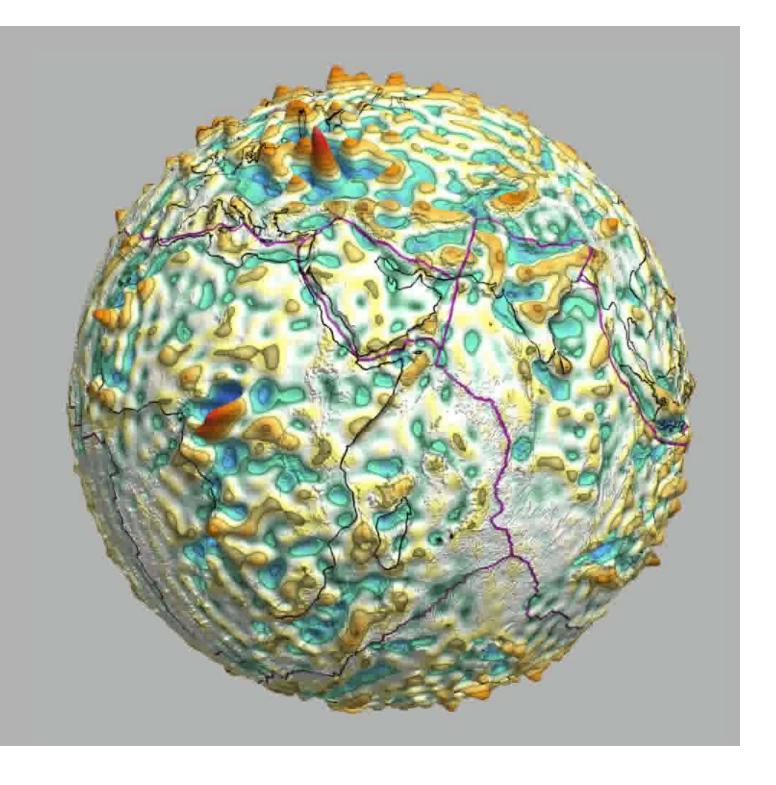
Rother and Maus, 2005



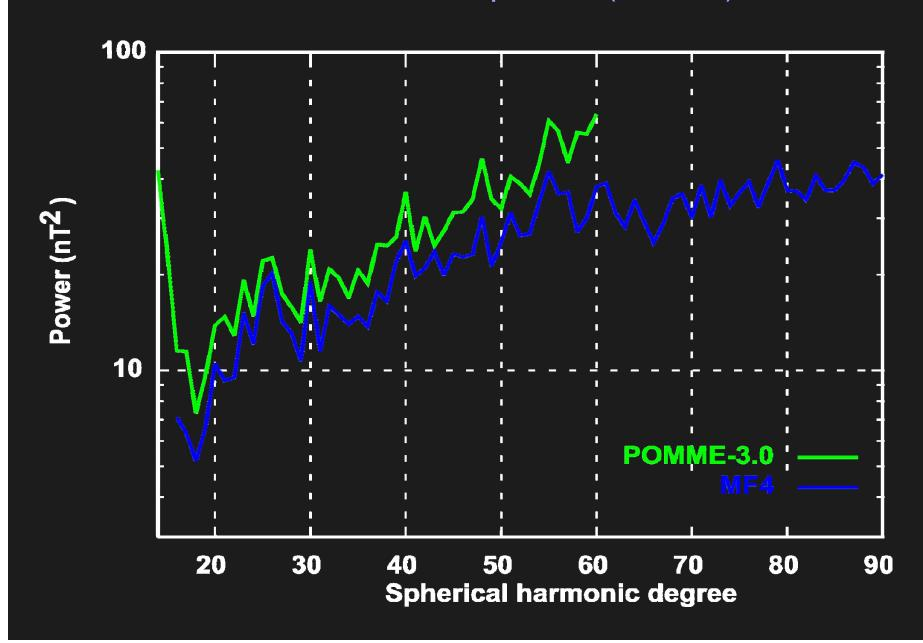
Visible crustal magetic field (MF4 model to SH deg 90)

Downward continued to 100 km altitude

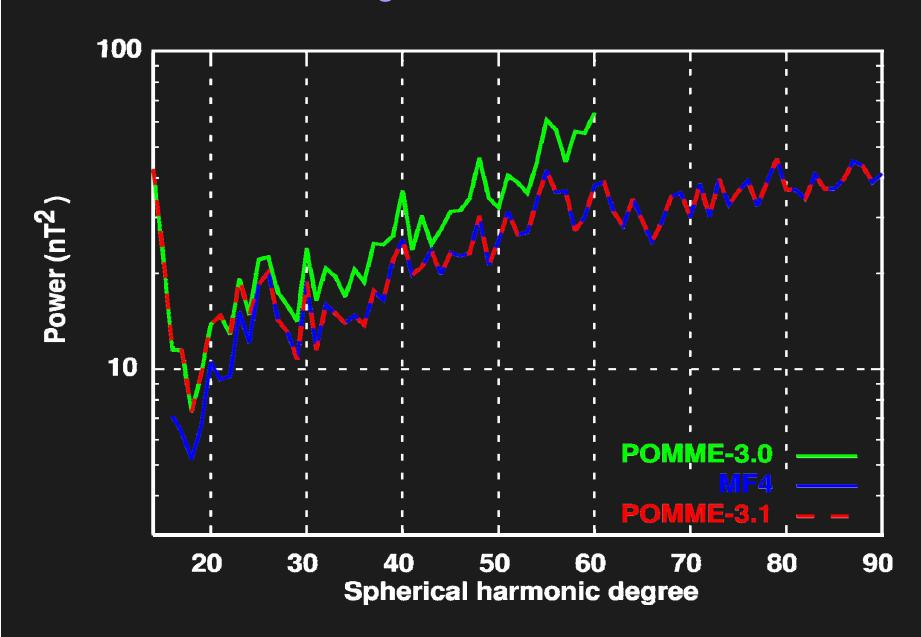
Rother and Maus, 2005

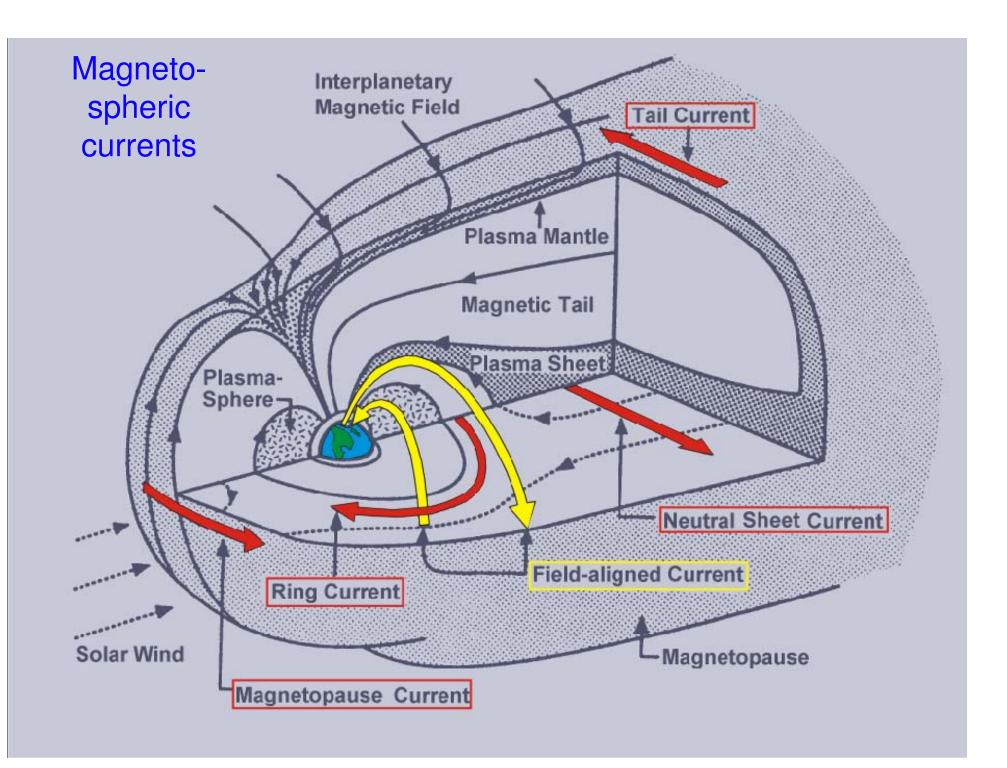


Internal Field Spectra (Lowes)



Merged internal field

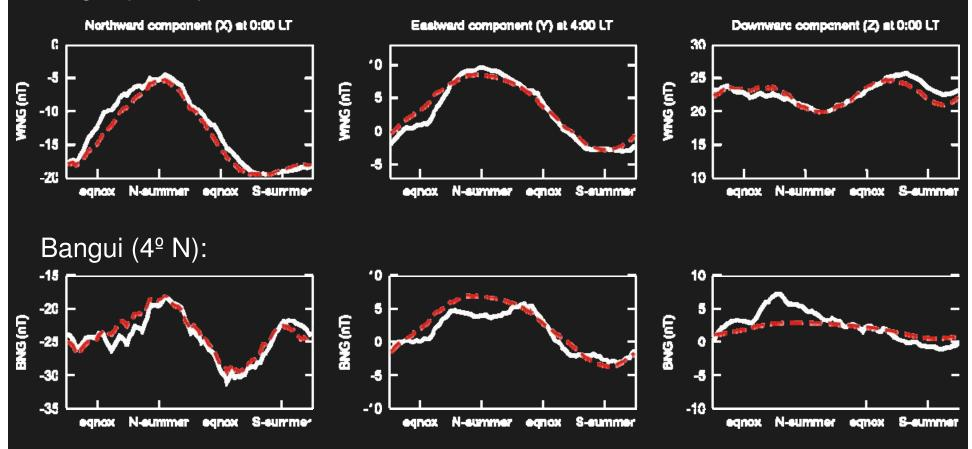




Magnetospheric I,G I fields Gı annual Sun variation Winter, 12:00 UT Summer, 12:00 UT G Gı diurnal Sun variation 0:00 UT, Summer 12:00 UT, Summer

Annual variations in ground observatory data

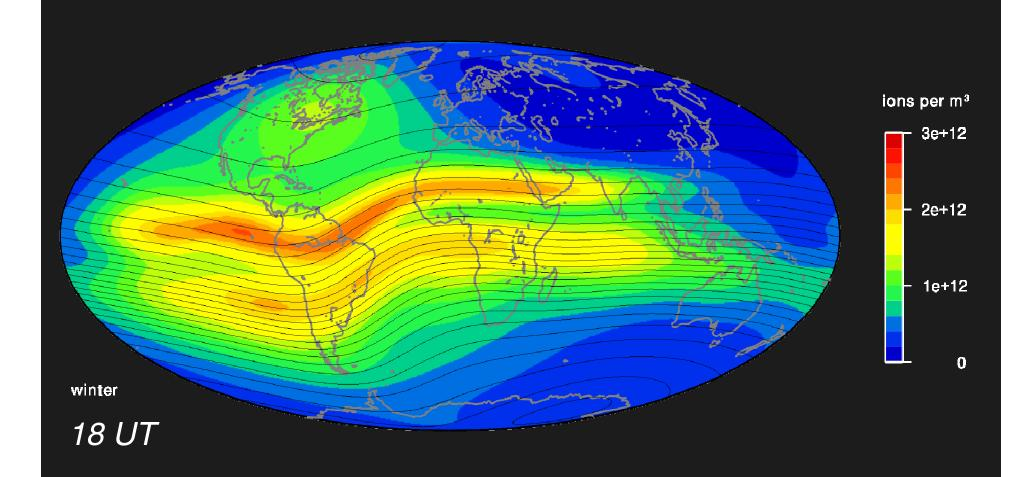
Wingst (54º N):



Magnetospheric field model estimated from CHAMP and Oersted data with 24h LT coverage

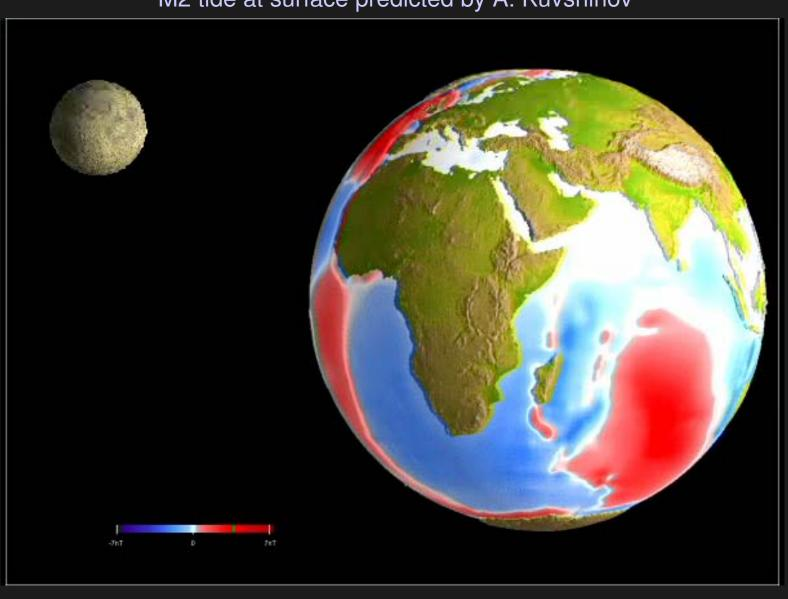
Maus and Lühr, GJI, 2005

Ionospheric fields (shown here: plasma density at 400 km altitude)

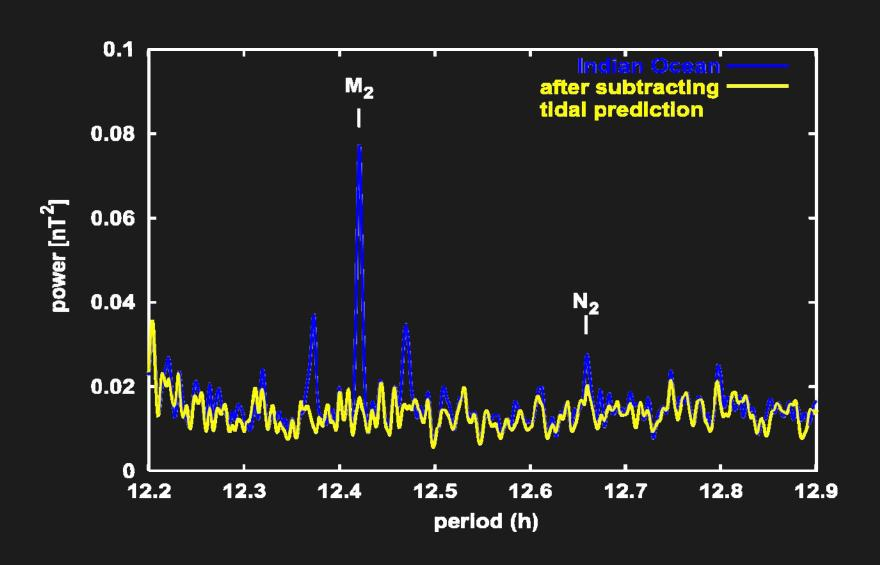


Ocean tidal magnetic fields

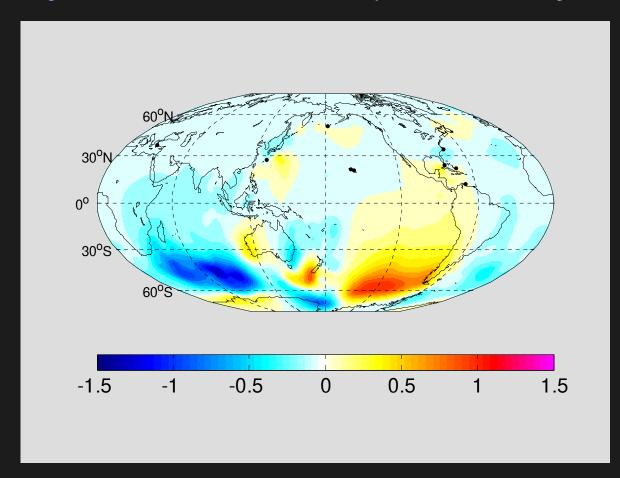
M2 tide at surface predicted by A. Kuvshinov



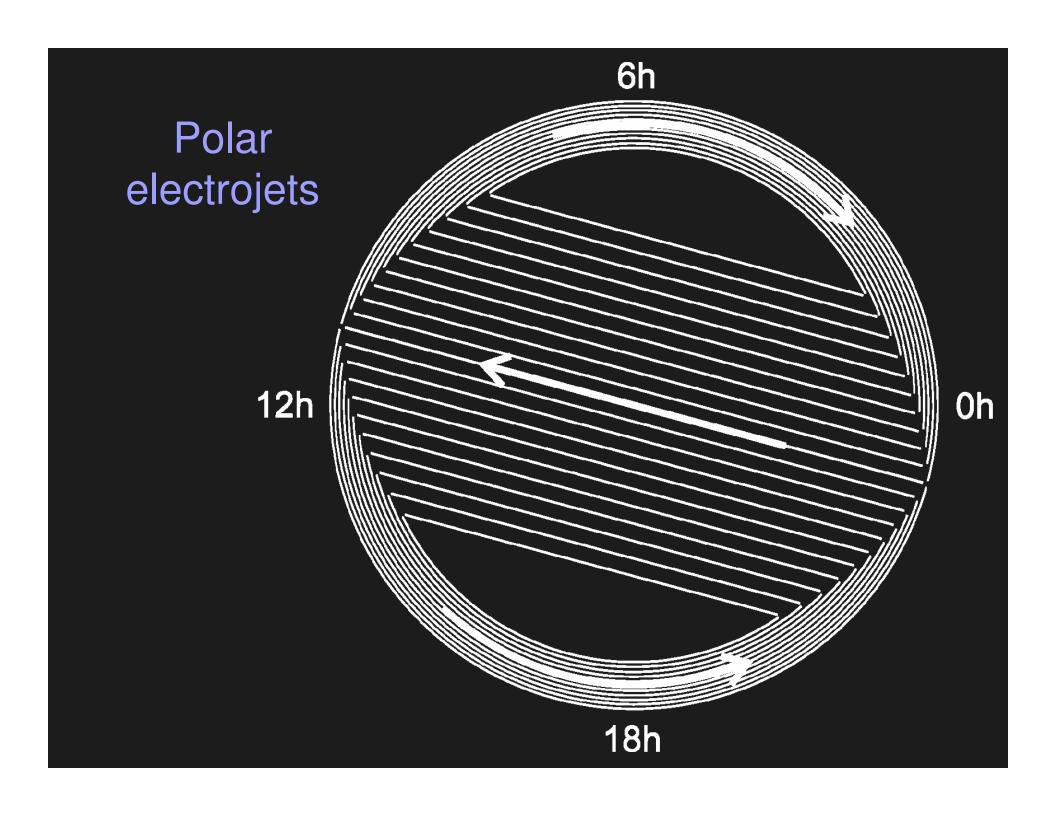
Ocean signal: Spectra before/after correction using predictions by Alexei Kuvshinov



Steady ocean circulation (after Manoj et al.)



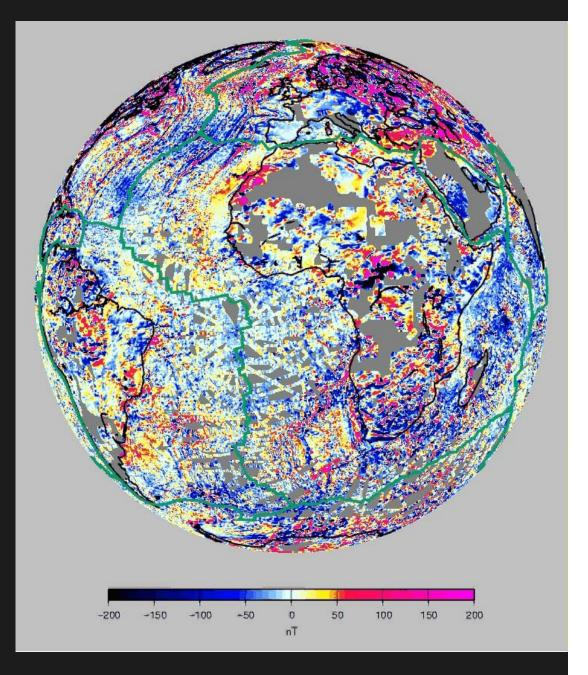
- Generates fields of up to 2 nT at satellite altitude
- Should be subtracted from MF4 model



Near-surface data

Presently available:

- Continental scale aeromagnetic compilations
- Project Magnet aeromagnetic data
- NGDC marine data



Summary

Pomme-3.1 is a merger of Pomme-3.0 and MF4

- Main field (including SV and SA to degree 16)
- Crustal field to degree 90
- Magnetospheric/induced field (Est/Ist, IMF)

Model, software and input data available at:

http://geomag.colorado.edu/model.html

http://www.gfz-potsdam.de/pb2/pb23/Models/







